



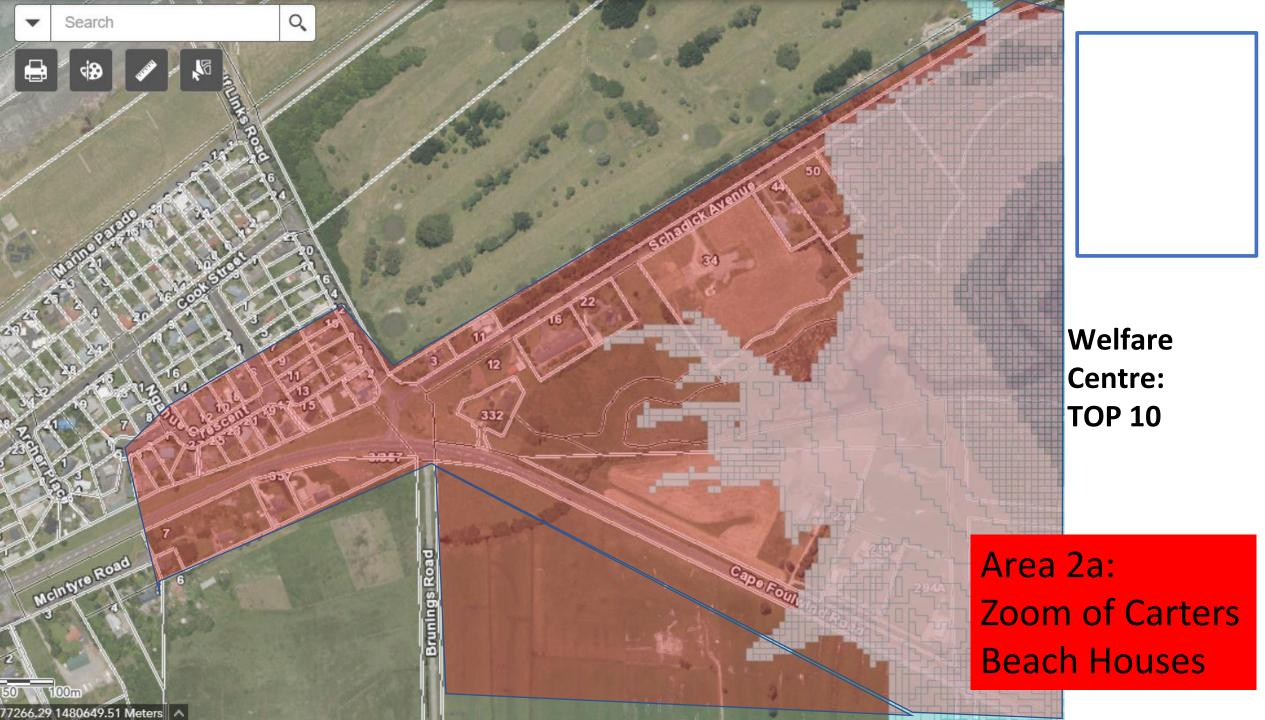
Welfare Centre: SOUTH SCHOOL

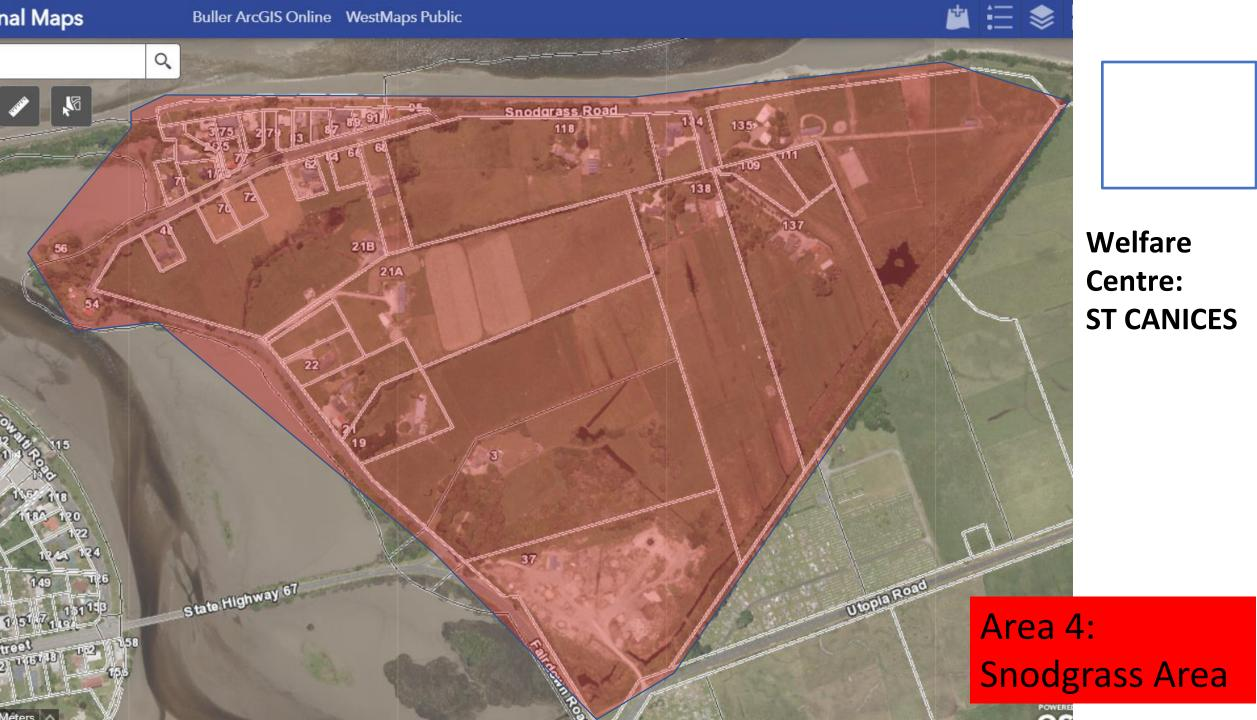
Area 1 Domain Area



# Welfare Centre: TOP 10

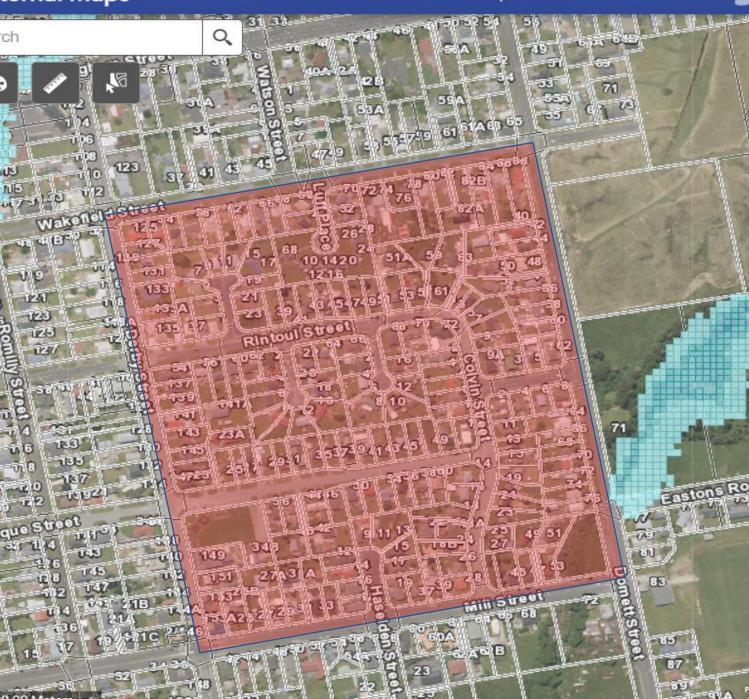
Area 2: Greater Carters Beach including Rural Areas





#### ternal Maps

Buller ArcGIS Online WestMaps Public





# Welfare Centre: ST CANICES

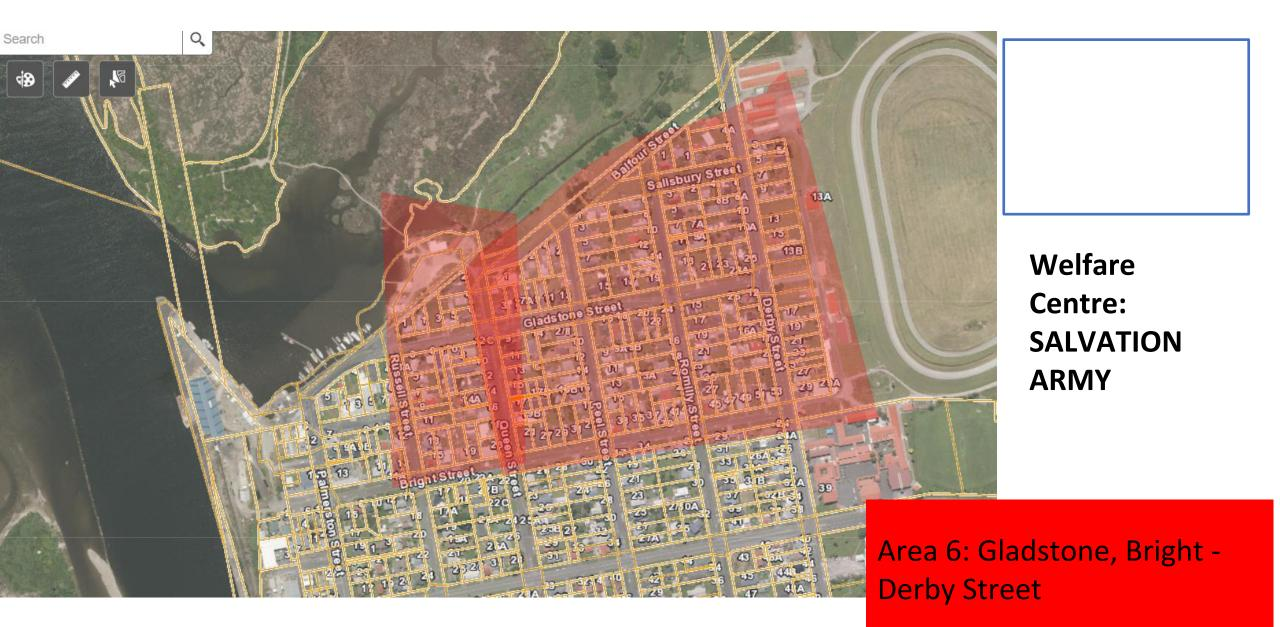
Area 3: Mill/Derby/ Wakefield/ Domett Area



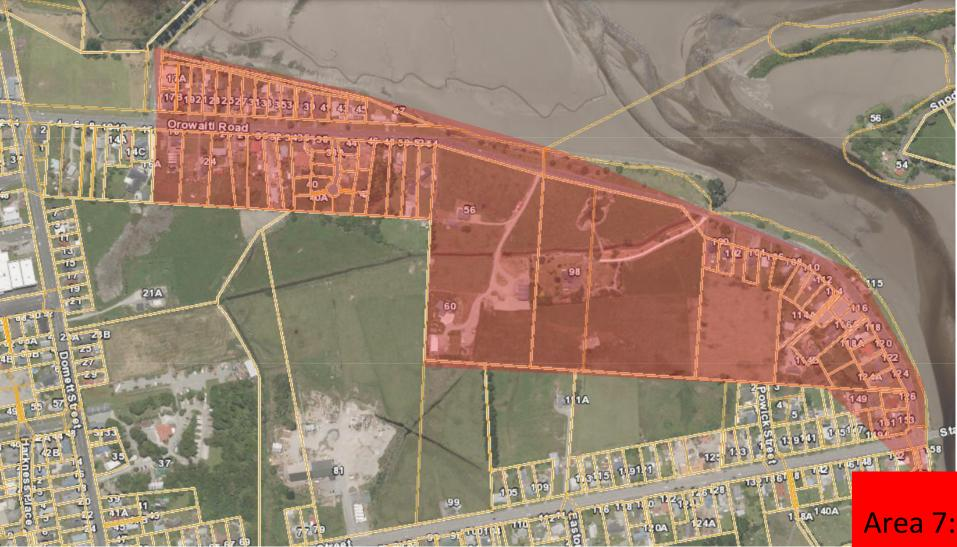
#### Area 5 – Craddock, Shelswell, Forbes Coates, Derby and Beach Drive

Area 5: Craddock, Shelswell, Forbes, Coates, Derby and Beach Drive

#### Area 6 – Gladstone, Bright – Derby Street



#### Area 7 – Orowaiti Road



### Welfare Centre: ST CANICES

## Area 7: Orowaiti Road

